

Hydrologic Monitoring in the Central Pine Barrens

CENTRAL PINE BARREN COMMISSION - ANNUAL PROJECT UPDATE

MARCH 16, 2022

IRENE FISHER, AMY SIMONSON, NATALIE CHEUNG AND AMANDA MAY

This information is preliminary and subject to revision. It is being provided to meet the need for timely best science. The information is provided on the condition that peither the U.S. Geological Survey nor the U.S. Government shall be held liable for any damages resulting from the authorized or unauthorized use of the information.

U.S. Department of the Interior U.S. Geological Survey

Objective: 5-year monitoring program

Expand and operate a comprehensive water-resources monitoring program for the Central Pine Barrens region



- Publicly accessible database of hydrologic conditions
- Baseline of waterresources conditions to assess hydrologic changes and trends
- Provide a data resource to monitor ecohydrologic stress



Monitoring Network of Surface and Groundwater Continuous GW site Stream sites Groundwater sites **Central Pine Barrens** ZONE Compatible Growth Area **■USGS** Core Preservation Area

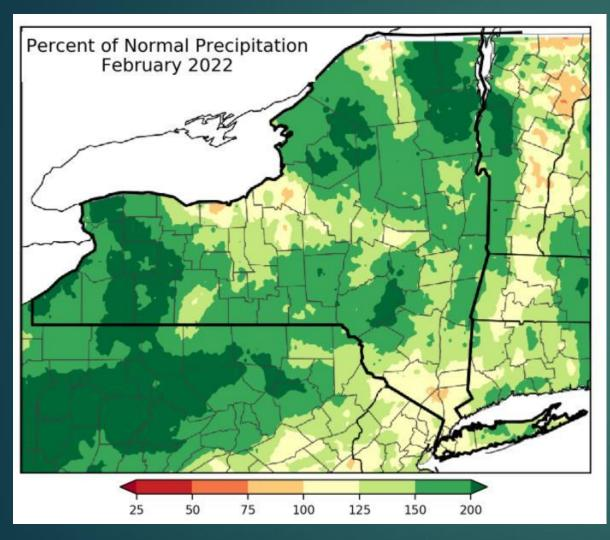
Project Timeline:

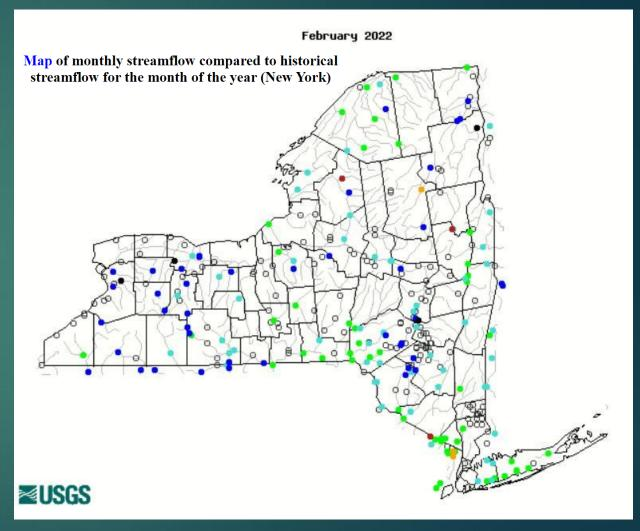
- ▶ Data collection Oct 2017 through Sept 2022
 - ▶ 3 Carmans River locations Aug 2018 through Jun 2023
- Publication of annual data summaries
 - ▶ 2021 data release in review, available in summer 2022
- Interpretative report: Winter 2024 (after 5th year of data year collection)





Precipitation & Streamflow, February 2022







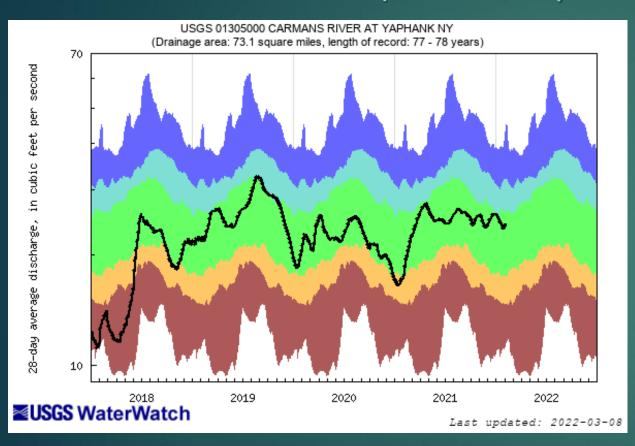


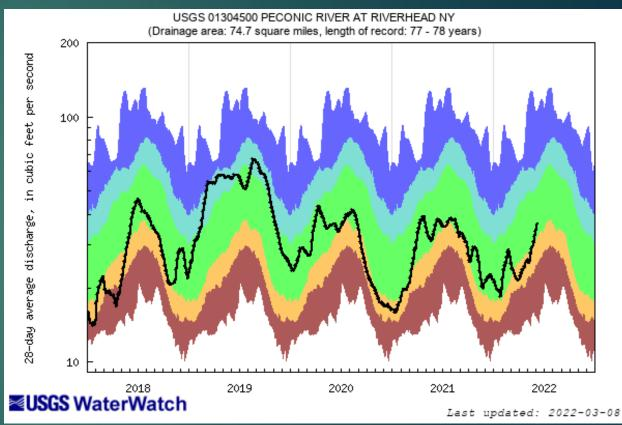


2017-2022 Duration Hydrographs


Carmans River (01305000)

Peconic River (01304500)





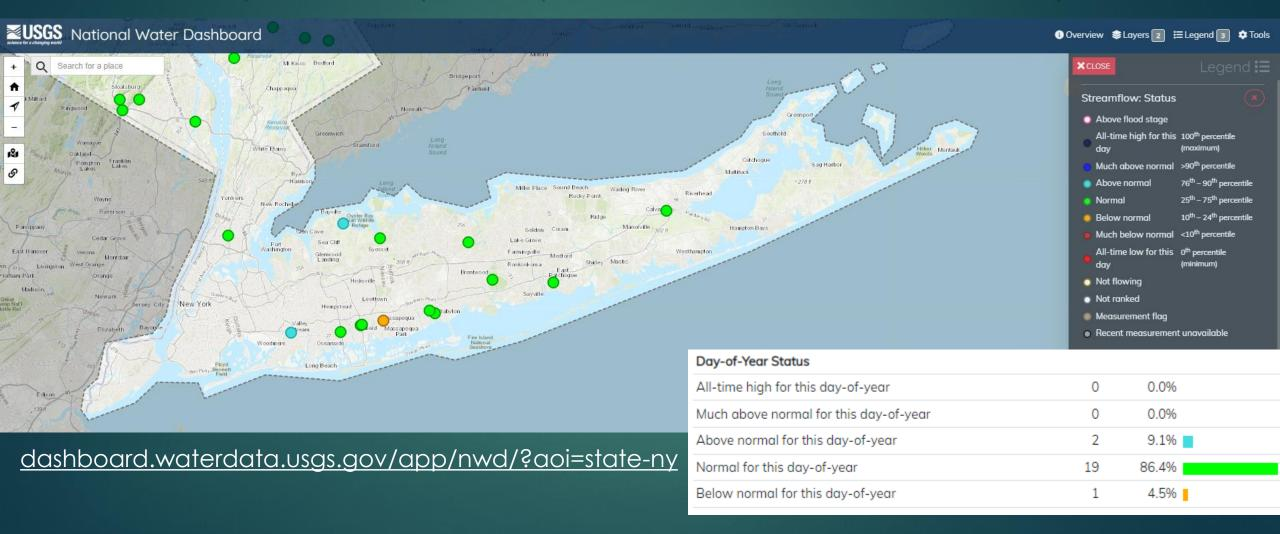
https://waterwatch.usgs.gov/





National Water Dashboard, Streamflow

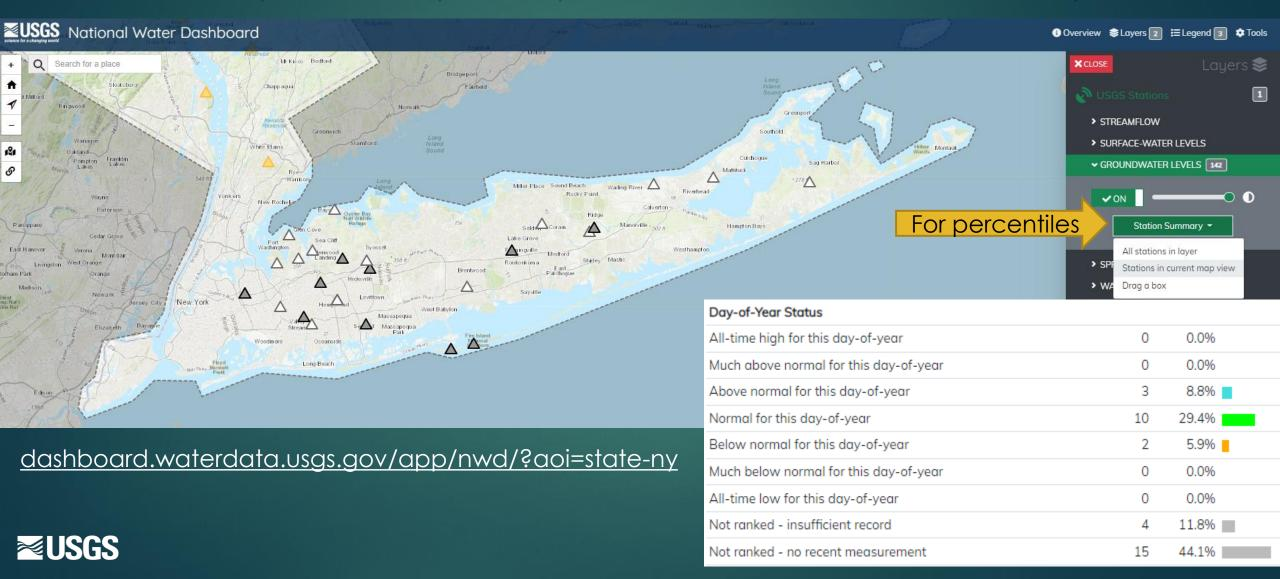
Not "experimental" anymore – replacement for Real-Time Water Data delivery





National Water Dashboard, Groundwater

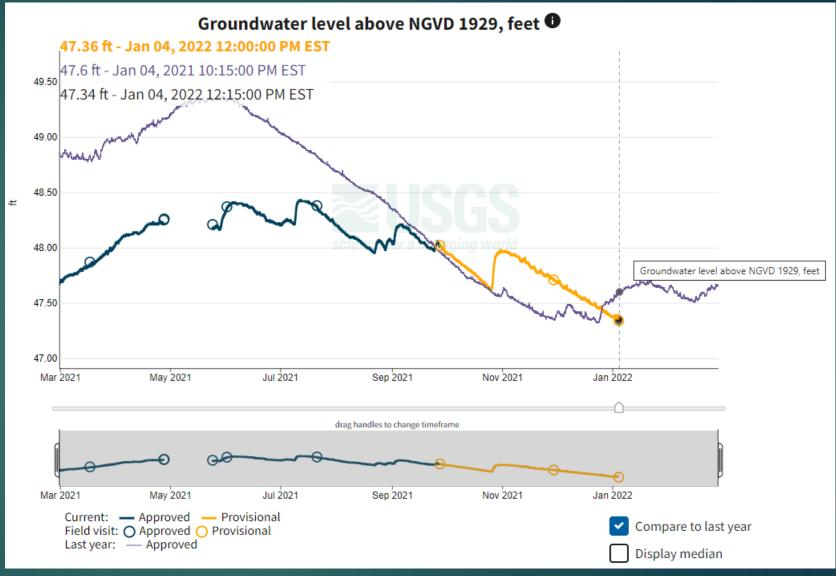
Not "experimental" anymore – replacement for Real-Time Water Data delivery



"BETA" Hydrograph 6413. 2



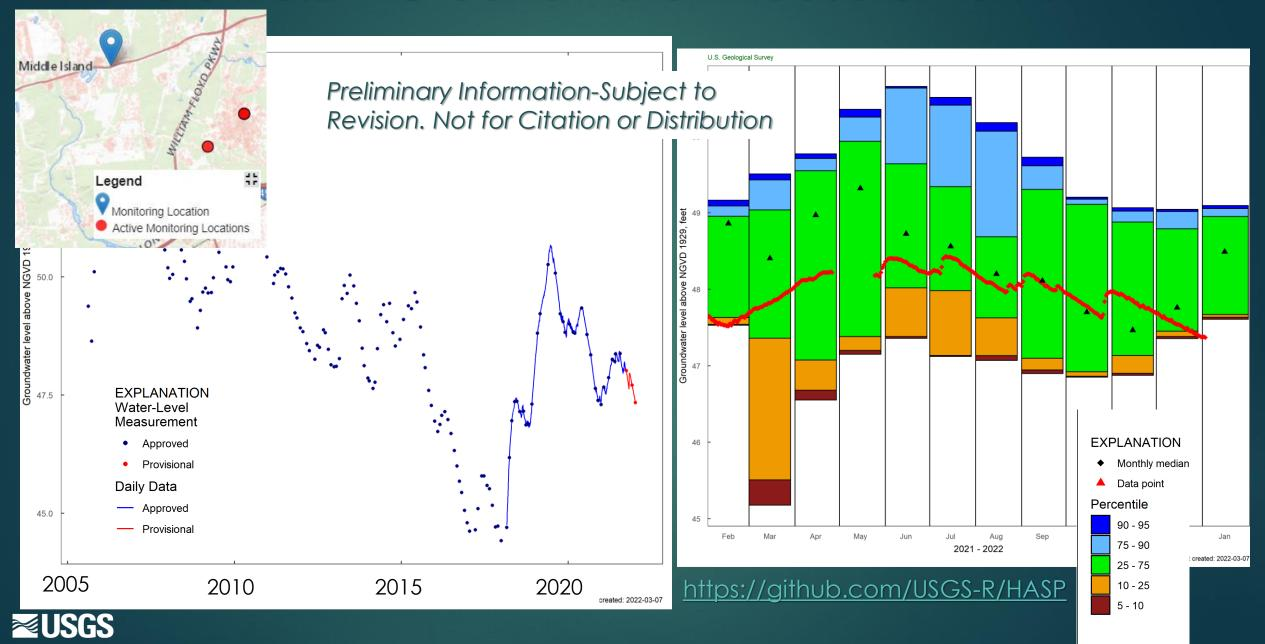
https://waterdata.usgs.gov/blog
/how-to-use-nextgen-pages/



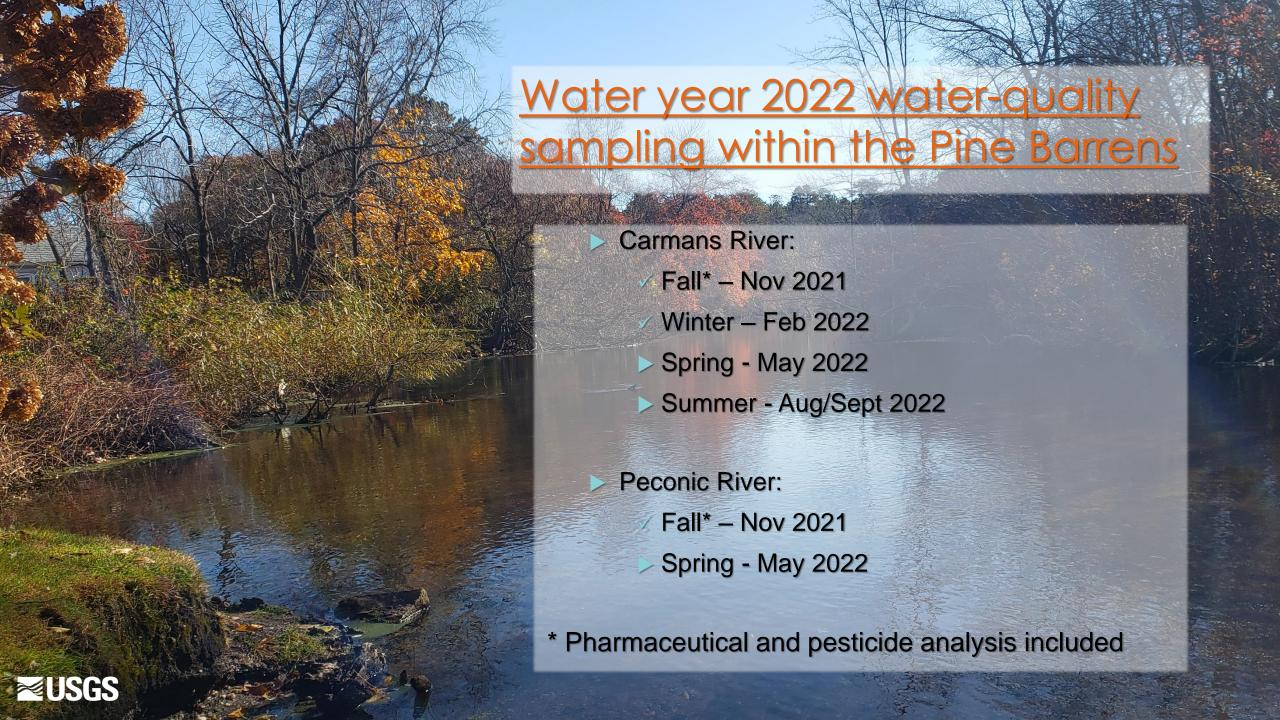
https://waterdata.usgs.gov/monitoring-location/405308072553102/



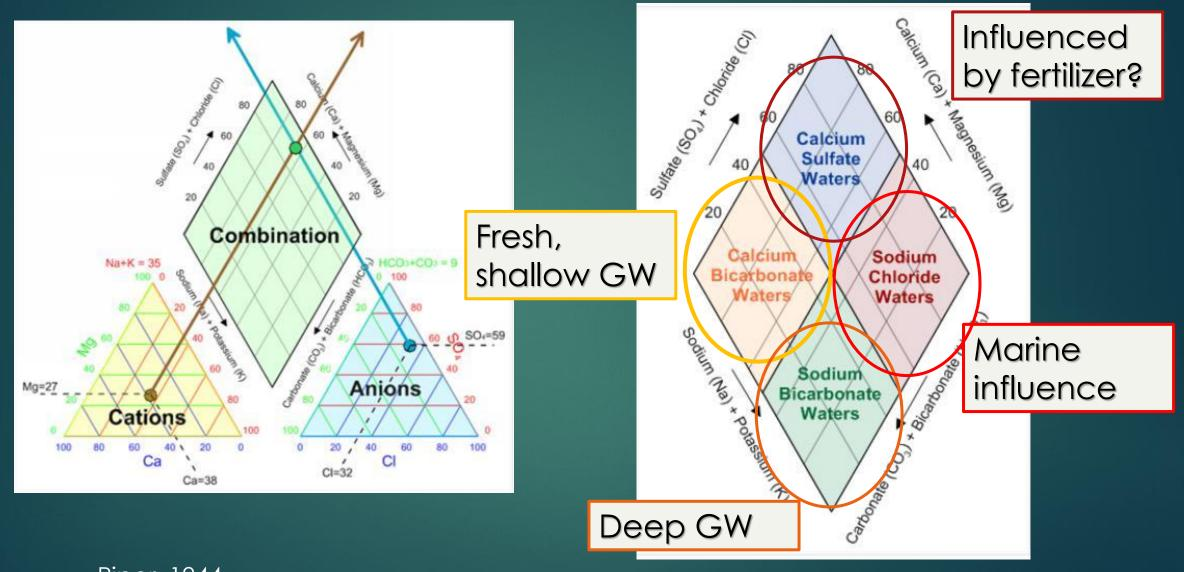
S 6413.2 – Groundwater Measurements







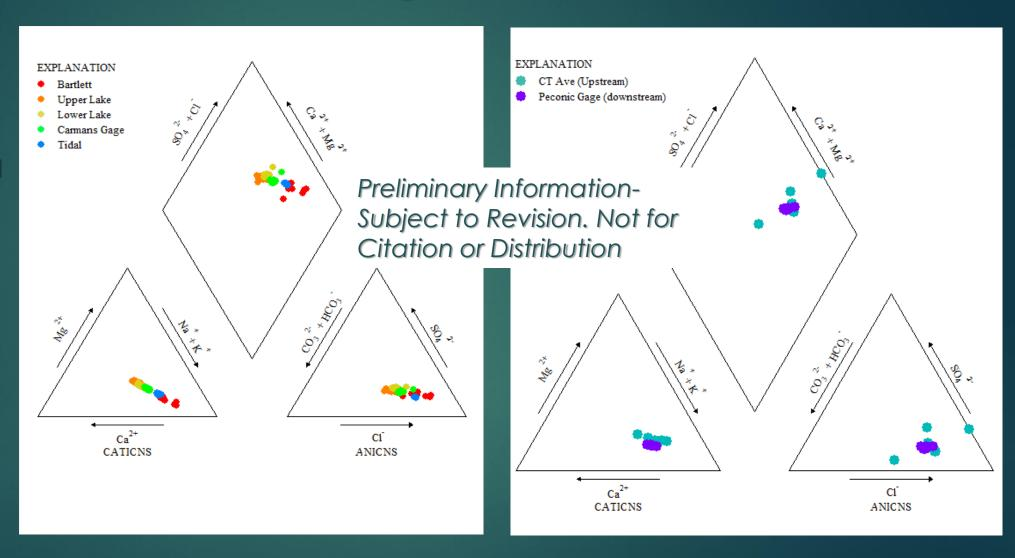
Piper Plot – visualizing stream chemistry





Piper Plot – visualizing stream chemistry

- Sodium Chloride dominant/ Mixed type waters
- Note changes in ion dominance downstream in the Carmans River






NYSDEC Peconic River Ludwigia Control Project

- ► Ludwigia peploides creeping water primrose; invasive
- ▶ Pilot project began June 1, 2021 in Brown's Bog, adjacent to DEC Edwards Ave boat launch (Calverton)
- Application of herbicides Clearcast (imazamox) and ProcellaCOR (florpyrauxifen-benzyl)
- ► USGS pesticide monitoring includes analysis for imazamox. No detection for the herbicide in Long Island.
- Peconic River pesticide sample collection: Nov 2021
- More information on NYSDEC webpage: <u>Peconic River</u> <u>Ludwigia Control Project - NYS Dept. of Environmental</u> <u>Conservation</u> (https://www.dec.ny.gov/animals/122333.html)





Partners













Department of Environmental Conservation



